

India Meteorological Department (Ministry of Earth Sciences)

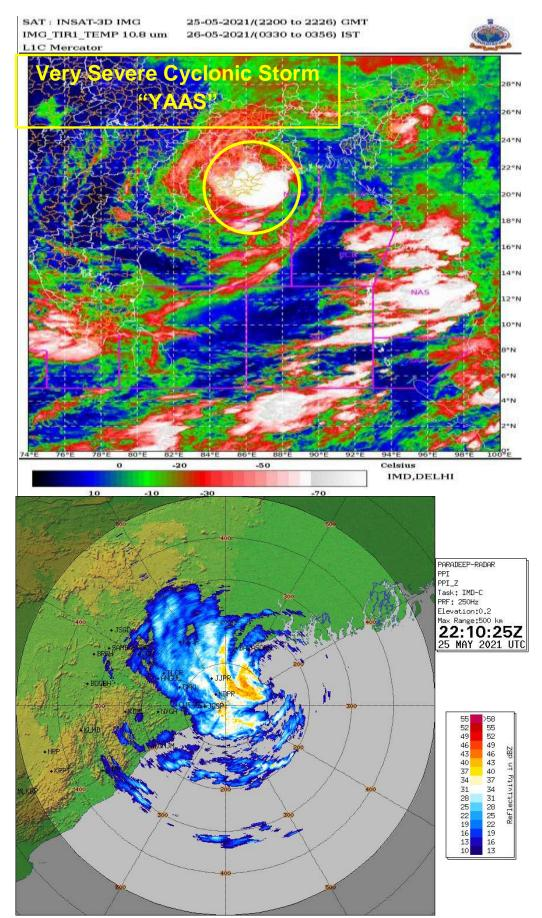
HOURLY UPDATE ON VERY SEVERE CYCLONIC STORM 'YAAS'

BULLETIN NO. 08

DATE: 26-05-2021 TIME OF ISSUE: 0415 HRS IST

DATE/TIME (IST) OF	BASED ON 26-05-2021 (0330 HRS IST)				
OBSERVATION					
LOCATION LATITUDE/LONGITUDE	THE VERY SEVERE CYCLONIC STORM 'YAAS' (PRONOUNCED AS 'YASS') LAY CENTRED AT 0330 HRS IST OF THE 26 TH MAY, 2021 OVER NORTHWEST BAY OF BENGAL NEAR LATITUDE 20.5°N AND LONGITUDE 87.5°E, ABOUT 70 KM EAST-SOUTHEAST OF DHAMRA., 90 KM EAST-NORTHEAST OF PARADIP, 130 KM SOUTH-SOUTHEAST OF BALASORE AND 120 KM SOUTH OF DIGHA.				
CURRENT INTENSITY NEAR CENTRE	130-140 KMPH GUSTING TO 155 KMPH				
PAST MOVEMENT	MOVED NORTH-NORTHWESTWARDS WITH A SPEED OF ABOUT 12 KMPH DURING PAST 06 HOURS.				
FORECAST MOVEMENT AND INTENSITY	IT IS LIKELY TO MOVE NORTH-NORTHWESTWARDS, AND REACH NEAR NORTH ODISHA COAST CLOSE TO DHAMRA PORT BY THE EARLY MORNING OF WEDNESDAY, THE 26TH MAY. IT IS VERY LIKELY TO CROSS NORTH ODISHA-WEST BENGAL COASTS BETWEEN PARADIP AND SAGAR ISLANDS CLOSE TO NORTH OF DHAMRA AND SOUTH OF BALASORE, DURING NOON OF WEDNESDAY, THE 26TH MAY AS A VERY SEVERE CYCLONIC STORM WITH WIND SPEED OF 130-140 GUSTING TO 155 KMPH.				
FORECAST RAINFALL	ODISHA: LIGHT TO MODERATE RAINFALL AT MOST PLACES WITH HEAVY TO VERY HEAVY RAINS AT A FEW PLACES WITH EXTREMELY HEAVY FALLS AT ISOLATED PLACES IN JAGATSINGHPUR, KENDRAPARA, JAJPUR, BHADRAK, BALASORE, MAYURBHANJ, CUTTACK, DHENKANAL, KEONJHARGARH AND HEAVY FALLS AT ISOLATED PLACES IN PURI, KHURDA, ANGUL, DEOGARH, SUNDERGARH ON 26 TH MAY. WEST BENGAL: LIGHT TO MODERATE RAINFALL AT MOST PLACES WITH EXTREMELY HEAVY RAINFALL AT ISOLATED PLACES OVER MEDINIPUR AND HEAVY TO VERY HEAVY RAINFALL AT ISOLATED PLACES OVER JHARGRAM, BANKURA, SOUTH 24 PARGANAS AND HEAVY FALLS AT ISOLATED PLACES OVER PURULIA, NADIA, MURSHIDABAD, EAST BARDHAMAN, HOWRAH, HOOGHLY, KOLKATA, NORTH 24 PARGANAS, HALDIA, DARJEELING, KALIMPONG DISTRICTS ON				

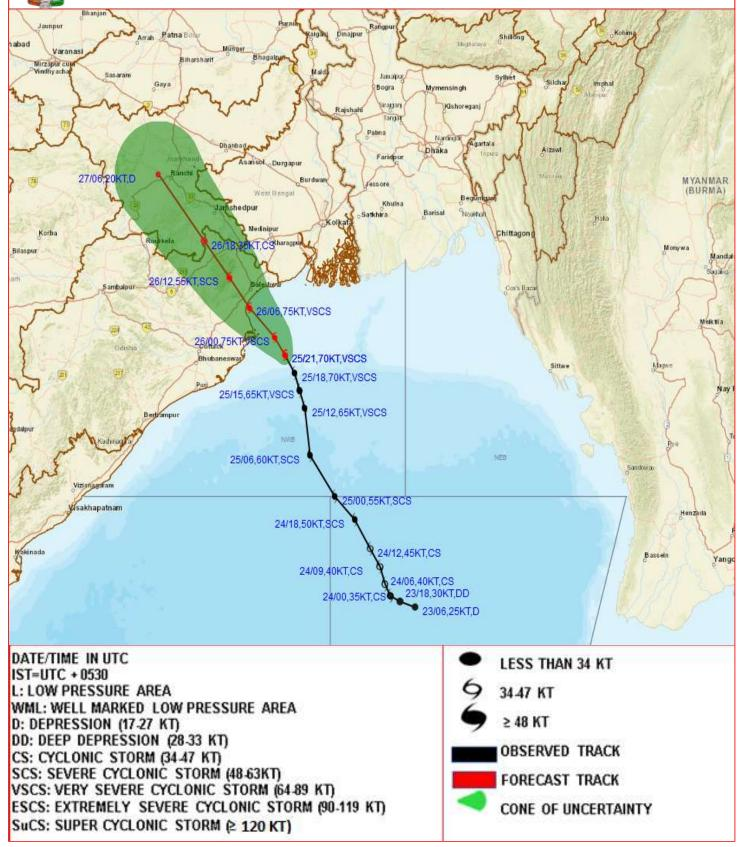
FORECAST WIND SPEED	26 TH MAY JHARKHAND: LIGHT TO MODERATE RAINFALL AT MOST PLACES WITH HEAVY TO VERY HEAVY RAINFALL AND EXTREMELY HEAVY FALLS AT ISOLATED PLACES ON 26 TH & 27 TH MAY. 130-140 KMPH GUSTTING TO 155 KMPH ALONG AND OFF
(KMPH) DURING LANDFALL	KENDRAPARA, BHADRAK AND BALASORE DISTRICTS.
FORECAST STORM SURGE	TIDAL WAVES OF HEIGHT 2-4 METERS ABOVE ASTRONOMICAL TIDE ARE LIKELY TO INUNDATE LOW LYING AREAS OF BALASORE, BHADRAK AND ABOUT 2 METERS ABOVE ASTRONOMICAL TIDE ARE LIKELY TO INUNDATE LOW LYING AREAS OF MEDINIPUR, SOUTH 24 PARGANAS, KENDRAPARA & JAGATSINGHPUR DISTRICTS AROUND THE TIME OF LANDFALL.
REALISED WEATHER	WIND REPORTED AT 0330 HOURS IST OF 26.05.2021 IN KMPH: 80-90 KMPH GUSTING To 100 KMPH PREVAILS ALONG AND OFF NORTH ODISHA COAST. 70-80 KMPH GUSTING To 90 KMPH PREVAILS ALONG AND OFF ADJOINING WEST BENGAL COAST. ODISHA: - PARADIP- 41, BHUBANESHWAR-26, BALASORE-41, GOPALPUR-11, PURI-7 AND CHANDBALI-22. WEST BENGAL: - DIGHA- 41.
	RAINFALL IN CM (REPORTED DURING 0830 HOURS IST OF 25.05.2021 TO 0330 HOURS IST OF 26.05.2021): ODISHA:- BALASORE-2.5, CHANDABALI- 15.1, PARADIP-16.7, BHUBANESHWAR-2.7 AND PURI-1.9. WEST BENGAL: DIGHA-4.1 and DIAMOND HARBOUR-1.2



Latest imagery from Doppler Weather RADAR Paradip



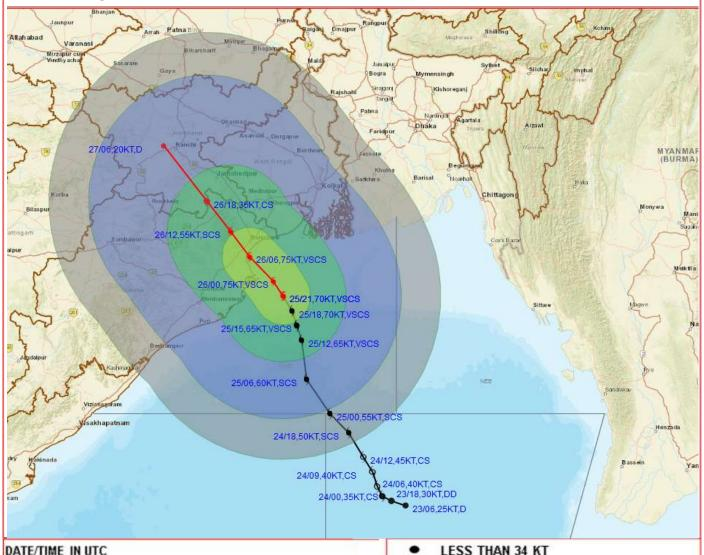
OBSERVED AND FORECAST TRACK ALONGWITH CONE OF UNCERTAINITY OF VERY SEVERE CYCLONIC STORM "YAAS" OVER NORTHWEST BAY OF BENGAL BASED ON 2100 UTC OF 25th MAY, 2021





OBSERVED AND FORECAST TRACK ALONGWITH QUADRANT WIND DISTRIBUTION OF VERY SEVERE CYCLONIC STORM "YAAS" OVER NORTHWEST BAY OF BENGAL BASED ON 2100 UTC OF 25th MAY,





DATE/TIME IN UTC IST=UTC + 0530

L: LOW PRESSURE AREA

WML: WELL MARKED LOW PRESSURE AREA

D: DEPRESSION (17-27 KT)
DD: DEEP DEPRESSION (28-33 KT)
CS: CYCLONIC STORM (34-47 KT)

CS: CYCLONIC STORM (34.47 KT) SCS: SEVERE CYCLONIC STORM (48.63KT)

VSCS: VERY SEVERE CYCLONIC STORM (64-89 KT)

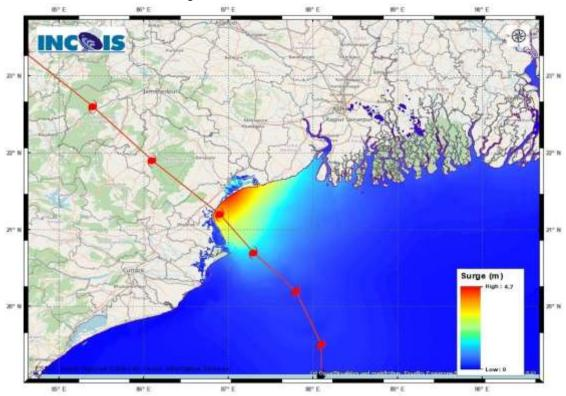
ESCS: EXTREMELY SEVERE CYCLONIC STORM (90-119 KT)

SuCS: SUPER CYCLONIC STORM № 120 KT)

LESS THAN 34 KT
6 34.47 KT
≥ 48 KT
OBSERVED TRACK
FORECAST TRACK
CONE OF UNCERTAINTY
AREA OF MAXIMUM SUSTAINED WIND SPEED:
28-33 KT (52-61 KMPH)
34-49 KT (62-91 KMPH)
50-63 KT (92-117 KMPH)
≥ 64 KT (≥118 KMPH)

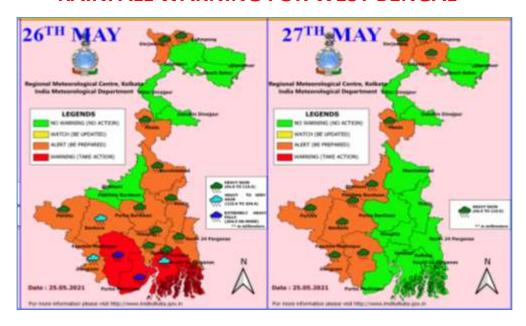
IMPACT OVER THE SEA						
MSW (knot/kmph)	Impact	Action				
28-33 (52-61)	Very rough seas	Total suspension of fishing operations Total suspension of fishing operations				
34-49 (62-91)	High to very high seas					
50-63 (92-117)	Very high seas	Total suspension of fishing operations				
≥ 64 (≥118)	Phenomenal	Total suspension of fishing operations				

Storm Surge Forecast around the time of Landfall:

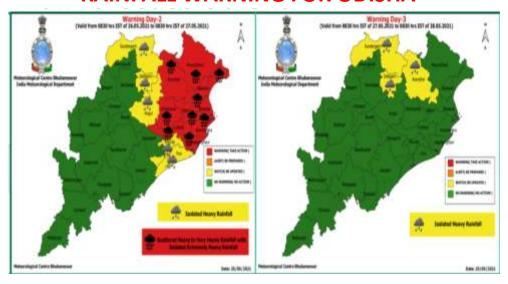


MANDAL/TALUK	DISTRICT	STATE / UNION TERRITO RY	NEAREST PLACEOF HABITATIO N	STORM SURGE (m)	EXPECTED INUNDATION EXTENT (km)
Baleshwar	Baleshwar	Odisha	Kumbhirgari	2.2-4.7	Upto 3.53
Bhadrak	Bhadrak	Odisha	Mohanpur	1.5-3.9	Upto 9.00
Jagatsinghpur	Jagatsinghapur	Odisha	Musadia	0.3-0.5	Upto 0.28
Kendraparha	Kendrapara	Odisha	Tikayat Nagar	0.2-1.7	Upto 5.47
Kanthi	Purba Medinipur	West Bengal	Safar Chata	0.5-2.9	Upto 1.50
Diamond Harbour	South 24 Parganas	West Bengal	Chakloknath	0.2-1.2	Upto 0.78
Basirhat	North 24 Parganas	West Bengal	Amlamethi	0.3-1.0	Upto 0.37
Tamluk	Purba Medinipur	West Bengal	Jamitta	0.3-1.3	Upto 0.42
Uluberiya	Haora	West Bengal	Denanchar OrphuliChar	0.3-0.5	Upto 0.42

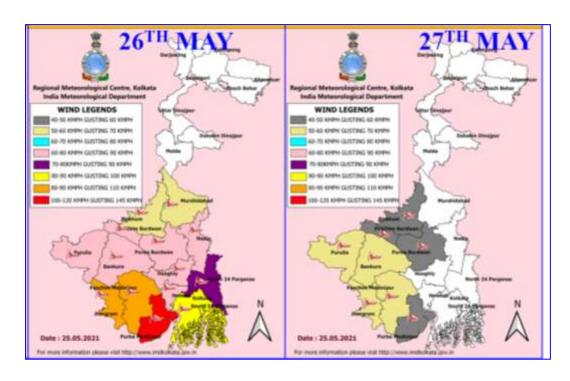
RAINFALL WARNING FOR WEST BENGAL



RAINFALL WARNING FOR ODISHA



WIND WARNING FOR WEST BENGAL



WIND WARNING FOR ODISHA

